

- Keep another handheld device ready with you.OR
- Keep open another Tab of your browser

☐ Before we begin !!!

Be the Force for the Good



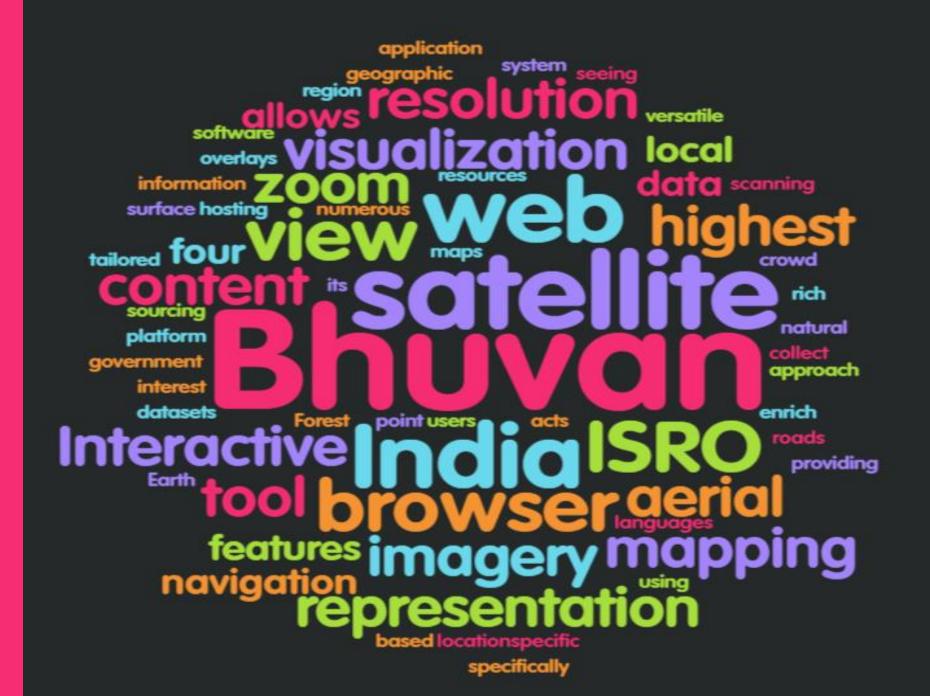


Exploring Bhuvan - Indian Geoportal

Today's Session

What is Bhuvan Geo-portal?

- Getting Familiar with it.
- Hands on activities.
- Classroom applications & ideas?





Advantages of BHUVAN

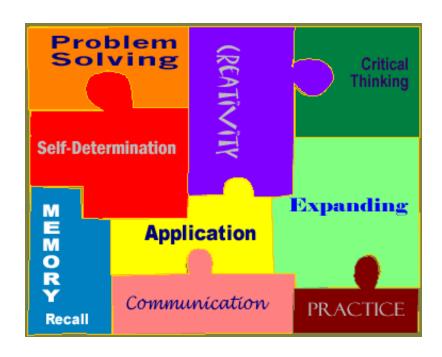


- 2D & 3D visualization interface.
- Collaborative mapping
- Thematic mapping
- Mark Points & Lines
- Measure Distance, Area
- Interrogate and retrieve spatial features
- Add your own layers
- □ Terrain Profile
- Comparative Analysis
- Swipe visual information

Why Use them?

Allows for pedagogical strategies

- Cooperative learning
- Active learning
- Experiential Learning
- Inquiry
- Constructivism

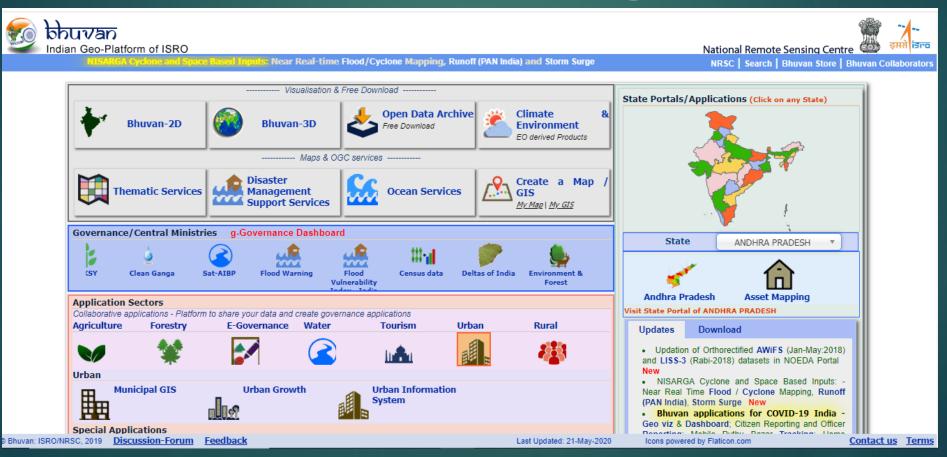


What is Bhuvan Geo-portal



- Hands on activities
- Classroom applications & ideas?

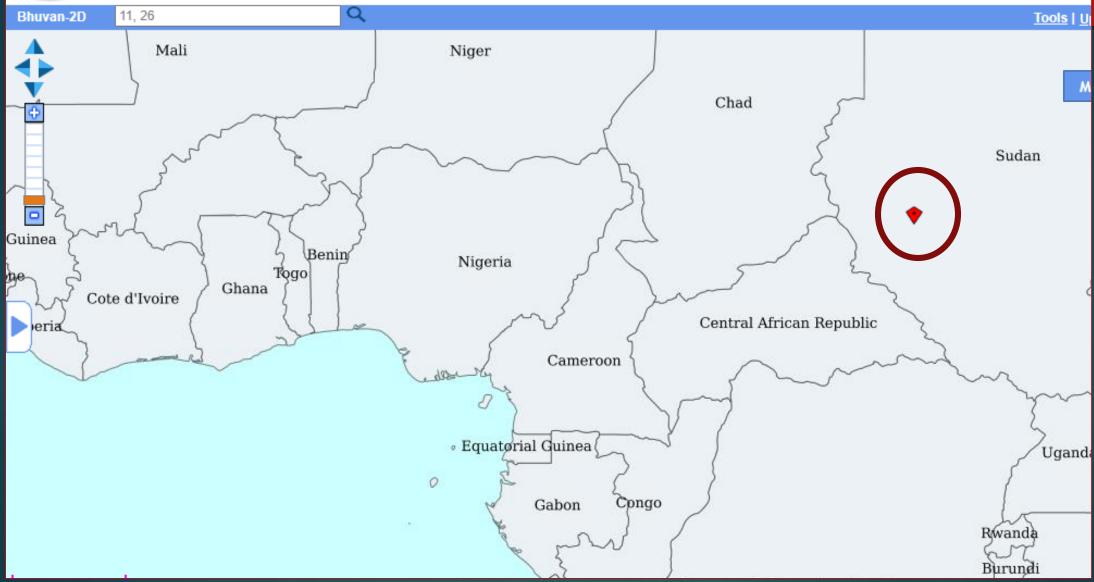
Getting Familiar with the Bhuvan bhuvan.nrsc.gov.in



Fly to your Birthday Coordinates

- ▶ Use the month for latitude and day for longitude. For example, if your birthday is November 26, your coordinates could be 11°N, 26°E.
- Search for 11, 26 on Bhuvan2D Which country did you land on?





- What is Bhuvan Geo-portal
- Getting Familiar with it.

Hands on activities

Classroom applications & ideas?

Passport Activity

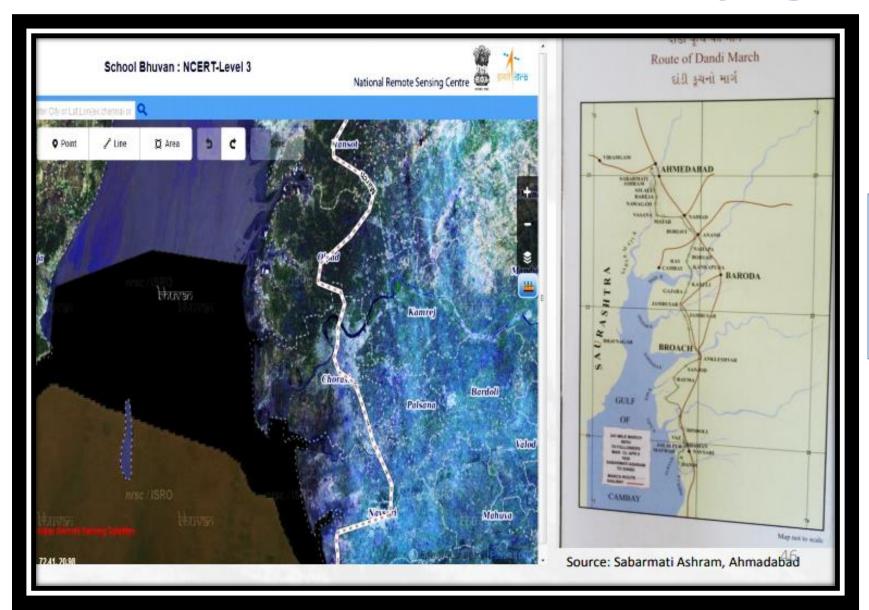


Using the Search bar in Bhuvan web randomly select a location or choose to preselect a location in India/your State and relate it to multiple content areas.

Lonar Lake in Buldhana of Maharashtra



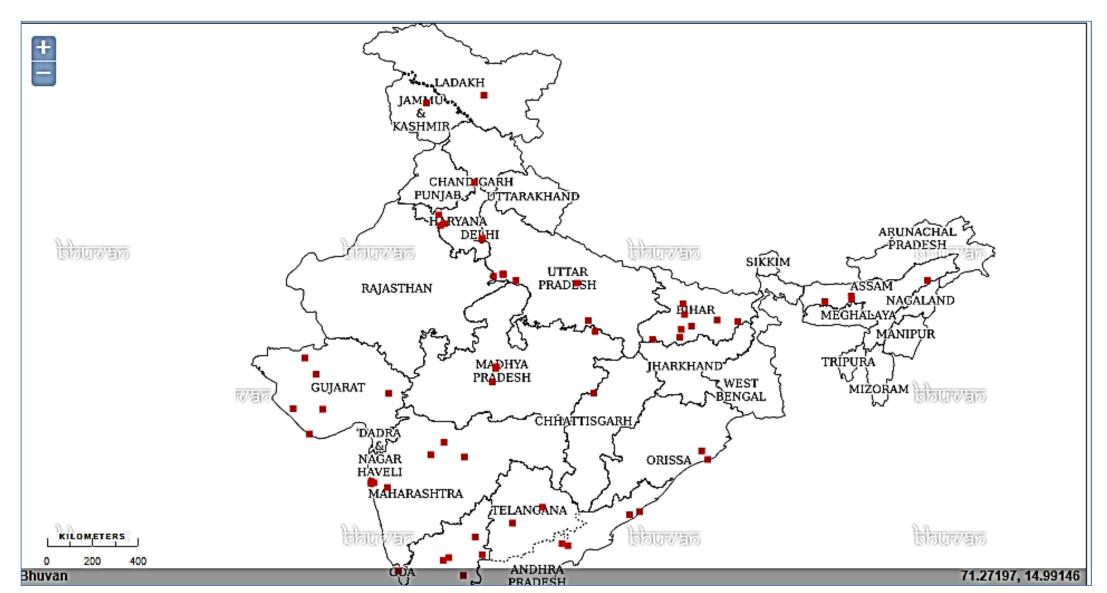
Dandi March: Salt Satyagraha



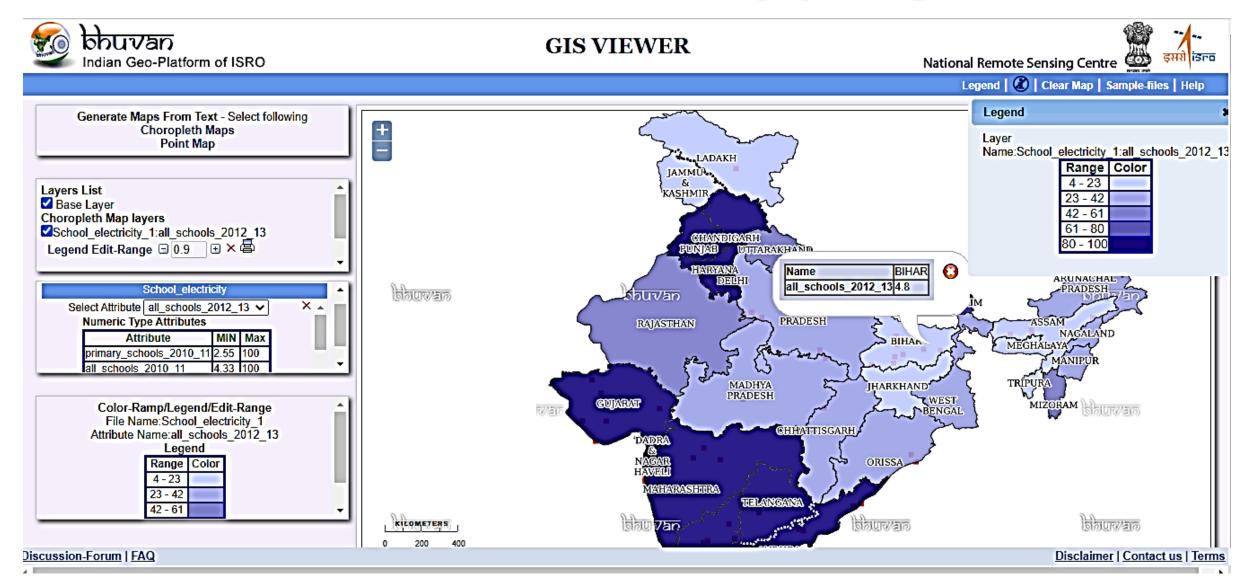
Source:

Dr. Aparna Pandey Professor of Geography NCERT, New Delhi

Selected Archaeological Sites - India



Thematic Mapping



Bhuvan in Social Science

- What is Bhuvan Geo-portal
- Getting Familiar with it.
- Hands on activities



Our Home – Intra-Class or Interschool Collaborative activity

- ► Use the Bhuvan 3D to foster student exploration of the ways that people around the country are living and compare and contrast others lifestyles to their own.
- Finally, students will apply their understanding of a different lifestyle by creating a journal entry written from the perspective of a student living in that community.

Other Suggestive activities

- Measure distances between two different destinations (e.g. school and home).
- Measure and compare the roof area of houses (students compare their roof area with a friend).

Other Suggestive activities

- Exploring location and general mapping skills including compass directions (north, south, east and west).
- Consolidate positional language with younger students.
- Explore various layers and discuss causes and effects.



- Maps can help us and our communities stay safe
- Map city hand-washing and hygiene stations.
- Map the spread of coronavirus cases in the City
- Map where to get tested for coronavirus in the City
- □ Live Polls: Crowd source information
- Engaging: Everybody is heard

More Ideas for the Classroom

Happy Geo-Porting!

THANK YOU



National ICT Award to Teachers

Ministry of Human Resource Development, Government of India






CERTIFIED EDUCATOR





UNESCO Bangkok Asia-Pacific Programme of Educational Innovation for Development





Suryaveer Singh S. D. Public School, BU, Pitampura, Delhi – 88